

# Dufftown View, Craigellachie, Moray

proposed erection of dwelling-house with integrated garage

Grounds for Review of Refusal of Planning Application
Planning reference - 17 / 01001 / APP







### contents

- 1. Introduction / Background to Application
- 2. The Proposal
- 3. The Site
- 4. Planning Policies
- 5. Main Issues answered in terms of planning policy (part A)
- 6. Main Issues answered in terms of planning policy (part B)
- 7. Reasons for Refusal and our justification
- 8. Conclusion







### Introduction / Background to Application

These grounds for review of a decision to refuse planning permission for a house on a site at Dufftown View are submitted under section 43A of the Town and Country Planning (Scotland) Act 1997 (as amended). This notice of review has been lodged within the prescribed three month period from the refusal of planning permission dated 7 August 2017.

The Council's reason(s) for this decision are as follows: The proposal is contrary to policies H7 and IMP1 of the Moray Local Plan for the following reasons:

- (i) the proposal comprises further ribbon development along the public road and when considered in conjunction with the house approvals adjoining and further to the west would represent a further build-up of housing to the detriment of the visual character of the setting and the otherwise dispersed housing settlement character.
- (ii) The further house proposed would have a significantly detrimental visual impact on a very exposed site which makes a significant contribution to the open rural character of the Moray countryside.

The report confirms that there were no technical objections to the proposal from any of the following statutory consultees - Environmental Health, Contaminated Land, Transportation and Scottish Water

# The Proposal



The proposal is for a single dwelling-house accessed from a minor public road to the north west of the site.

If approved, the site would be served by a public water supply and private drainage system.

Careful consideration has been given to the house layout / fenestration / detail and the resultant design is one of a contemporary style with traditional characteristics including vertically proportioned windows, gables with 40 - 45 degree'd pitches, gable widths no larger than 2.5 times the ground to eaves height, well placed velux rooflights and a general fenestration in keeping with a traditional cottage appearance while incorporating a modern feel.

In terms of material use, the walls will be finished with white or cream roughcast and natural stone with grey concrete tiles specified to the roof to imitate traditional natural slates.

The proposed house will be cut into the hillside without any unecessary build-up to integrate with the contours of the land.

Within the cutilage of the site itself a mixture of Birch, Larch, Rowan & Scot Pine trees and bushes at approx. 1.5m centres will be planted out to give a 25% foliage cover. All these trees will be at least half standard (approx. 1.5m in height) as noted on the site plan (DUFF-VIEW / PLANNING / 01).

Strathdee Properties Ltd. 2017

### The Site



The proposed site is situated to the north west of of Maggieknockater.

The topography of the site is such that it gently slopes from the north west to the south east direction.

The site is defined and bounded by at least 50% of existing boundaries. These consist of the following - an existing public road and mature tree backdrop to the north-west and an existing fenced property boundary to the north-east.

Strathdee Properties Ltd. 2017

Aerial image of site

# **Planning Policies**

- Moray Local Plan 2015
   The Local Plan assumes in favour of an application for a new house in the countryside provided certain criteria are met.
- Policy H7 sets out requirements on the siting and design of new houses in the open Countryside which;
  - a) reflect the traditional pattern of settlement in the locality and are sensitively integrated with the surrounding landform using natural backdrops, particularly where the site is clearly visible in the landscape. Obtrusive development (i.e. on a skyline, artificially elevated ground or in open settings such as the central area of a field) is not acceptable;
  - b) do not detract from the character or setting of existing buildings or their surrounding area when added to an existing grouping or create inappropriate ribbon development;
  - c) do not contribute to a build-up of development where the number of houses has the effect of changing the rural character of the area. Particular attention will be given to proposals in the open countryside where there has been a significant growth in the number of new house applications; and,
  - d) have at least 50% of the site boundaries as long established and are capable of distinguishing the site from surrounding land (e.g. dykes, hedgerows, fences, watercourses, woodlands, tracks and roadways).
- As regards design policy H7 also requires;
   a roof pitch of between 40 and 45 degrees, a gable width no more than 2.5
   times the height of the wall from ground to eaves, uniform external finishes
   including slate or slate effect roof tiles, a vertical emphasis and uniformity to
   windows, additional planting and boundaries sympathetic to the area.

### Moray Local Development Plan 2015

Policies including Introduction and Contents (90 page pdf 3.74 MB)

Settlement Statements

Action Programme

Supplementary Guidance

Proposals Maps

Strathdee Properties Ltd. 2017

# Main Issues answered in terms of planning policy (part A)

Having set out the policy background we would like to now consider the main issues that arise from the proposal in relation to this policy context. The main issues are considered to be;

- Principle of the site
- Design
- Infrastructure and servicing
- Loss of Woodland

#### • PRINCIPAL OF THE SITE

The Moray Local Plan in line with National Planning Policy is committed to the principle of well sited and designed new housing in the countryside.

Policy H7 (New Housing in the Open Countryside) is the predominent policy in terms of the acceptability of a new house in the countryside and states that new development should be "easily absorbed" into the landscape and should be "low impact and reflect the character of the surrounding area in terms of the traditional pattern of settlement."

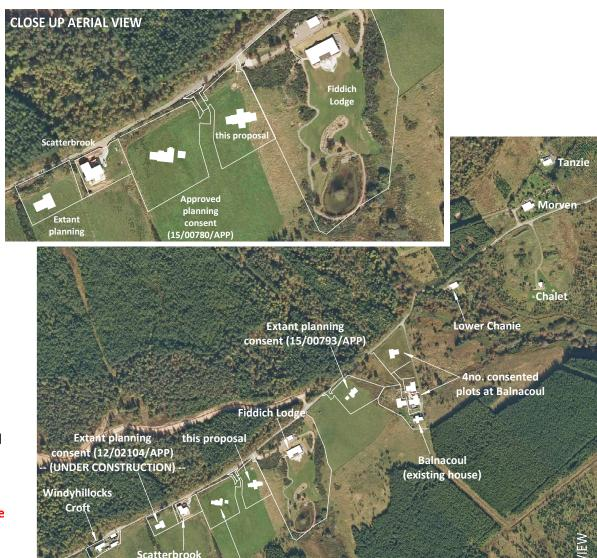
The application is for a single house and is in accordance with the main thrust of this policy.

There are four specific critera under the heading "siting" which have to be met for the principle of a site to be acceptable.

• In the first instance the house must reflect the traditional pattern of settlement in the locality and must be sensitively integrated with the surrounding landform using natural backdrops, particularly where the site is clearly visible in the landscape. Obtrusive developement (ie. on a skyline, artificially elevated ground or in open settings such as the central area of field) will not be acceptable.

The proposal will sit in a similar position to other houses nearby and will have a tree lined backdrop to help integrate it into the landscape and to ensure the dwelling will not be prominent. Please see photo below denoting the tree lined backdrop.





Approved planning consent (15/00780/APP

## Main Issues answered in terms of planning policy (part B)

• Secondly, it must not detract from the character or setting of existing buildings or the surrounding area when added to an existing grouping or create inappropriate ribbon development.

This gap site is located between three properties to the west (Scatterbrook, Planning Consent 12/02104/APP and Planning Consent 15/00780/APP) and one property to the east (Fiddich Lodge). Together these five properties would form a small cluster of dwellings.

Nearby, there are a number of existing houses which sit alone or in clusters. Therefore, this dwelling would be no different than these existing arrangements and would be entirely consistent with the settlement pattern in this area. Please see aerial view of the site in context of other nearby houses.

• Thirdly, it does not contribute to a build-up of development where the number of houses has the effect of changing the rural character of the area. Particular attention will be given to proposals in the open countryside where there has been a significant growth in the number of new house applications.

While it is acknowledged the proposal would increase the amount of houses within this area we very much feel that it would not change the rural character of this part of the countryside. The aerial photo on page 5 denotes the dwelling integrated into the landscape as part of the previously mentioned cluster.

 Lastly, Policy H7 states that the site should have 50% of it's boundaries as long established.

The site is defined and bounded by at least 50% of existing boundaries.

These consist of the following - an existing public road and mature tree backdrop to the north-west and a long established existing boundary (post and wire fence) to the north-east.

#### DESIGN

There are a a series of specific design requirements within policy H7.

They are all met by the proposal as follows a roof pitch of between 40-55 degrees, gable widths of no more than 2.5 times the height from ground to eaves level, uniform finishes, a vertical emphasis to the fenestration, existing planting within the plot and boundaries sympathetic to the area.

#### INFRASTRUCTURE AND SERVICING

Access, parking and drainage are all salient factors pertaining to this application and ones which can be easily accommodated.

 LOSS OF WOODLAND Not applicable.

Strathdee Properties Ltd. 2017

## Reasons for Refusal and our justification

- MORAY COUNCIL REASONS FOR REFUSAL -
- The proposal is contrary to policies H7 and IMP1of the Moray Local Plan for the following reasons:
- (i) the proposal comprises further ribbon development along the public road and when considered in conjunction with the house approvals adjoining and further to the west would represent a further build-up of housing to the detriment of the visual character of the setting and the otherwise dispersed housing settlement character.
- (ii) The further house proposed would have a significantly detrimental visual impact on a very exposed site which makes a significant contribution to the open rural character of the Moray countryside.

In response to the above we are keen to articulate our reasons why we feel this proposal would be acceptable. Please see below. –

#### THE PROPOSAL FITS IN WITH THE EXISTING SETTLEMENT PATTERN AND WOULD BE ACCEPTABLE IN OUR OPINION

This gap site is located between three properties to the west (Scatterbrook, Planning Consent 12/02104/APP and Planning Consent 15/00780/APP) and one property to the east (Fiddich Lodge). Together, these five properties would form a small cluster of dwellings. The Council make reference to the proposal creating further ribbon development and a further detrimental build up. We do not agree with this view. Nearby, there are a number of existing houses which sit in small clusters. This dwelling would be no different than these existing arrangements and would be entirely consistent with the settlement pattern in this area therefore it is difficult to see how the proposal would detract from the amenity, appearance or character of this area. Please see aerial view of the site in context of other nearby houses (page 5).

#### ADEQUATE BOUNDARY / BACKDROP / ENCLOSURE PROVISION

The dwelling-house, if approved, would be defined and bounded by at least 50% of existing boundaries. These boundaries would consist of the following - an existing public road and mature tree backdrop to the north-west and an existing fenced property boundary to the north-east.

#### • LARGE BACKDROP OF EXISTING MATURE TREES WILL HELP TO INTEGRATE HOUSE

A large backdrop of existing mature trees exists which will ensure the proposal blends in to the hillside. This will ensure the proposal blends into the landscape and that it will not be on a skyline location.



#### • DEMAND FOR RURAL DWELLING STOCK - THIS DWELLING WOULD BE A POSITIVE DEVELOPMENT

Recent experience has informed us that there is a demand for rural housing near to towns in Moray. This proposal would help alleviate the demand and while it is acknowledged the proposal would increase the amount of houses within this area we very much feel that it would not have a detrimental effect.

### Conclusion



We very much feel that we have shown how the proposed dwelling-house is acceptable under the criteria set out in the relevant local plan policies. It has also been shown that the proposal is acceptable in terms of design, access, parking and drainage.





The reasons for refusal suggest that the proposal would lead to a development that would detract from the charcter of this part of the countryside however we feel that when the proposal is considered within the overall context of the nearby houses and plots it will fit in very well, forming a cluster of dwellings reflective of other housing clusters in the area.

The design of the house meets the specific design requirements of the relevant local plan policy H7. It is also consistent with the criteria for an acceptable scale of house in the area.



From a development feasibility aspect, recent experience has informed us that there is now a high demand and need for rural accommodation, in the Moray area. Indeed, the vast majority of sites we sell are to local people and we feel it is very important to help meet this demand in order to retain skills and jobs in the area. This not only helps the local economy but also has a "knock on" effect in terms of local services, schools, shops and the wider economy as well. Further, in our view what cannot be underestimated after the recent financial downturn is the need for valuable work for local tradesmen and building merchants etc. We feel that there appears to be nothing to prevent the merits of the application allowing it to progress to approval. Should any unforeseen material consideration arise during determination, please advise us accordingly in order that remedial action and an appropriate response may be pursued. We respectfully ask that the appointed LRB panel approves this application.

Yours sincerely,

S.Reid, Strathdee Properties Ltd.







Strathdee Properties Ltd.
Viewfield Farm,
Craigellachie,
Aberlour,
Moray,
AB38 9QT



The Moray Council Council Office High Street Elgin IV30 1BX Tel: 01343 563 501 Fax: 01343 563 263 Email: development.control@moray.gov.uk

Applications cannot be validated until all the necessary documentation has been submitted and the required fee has been paid.

Thank you for completing this application form:

ONLINE REFERENCE

100056374-001

The online reference is the unique reference for your online form only. The Planning Authority will allocate an Application Number when your form is validated. Please quote this reference if you need to contact the planning Authority about this application.

Type of Application	
What is this application for? Please select one of the following: *	
Application for planning permission (including changes of use and surface mineral working).  Application for planning permission in principle.  Further application, (including renewal of planning permission, modification, variation or removal Application for Approval of Matters specified in conditions.	al of a planning condition etc)
Description of Proposal	
Please describe the proposal including any change of use: * (Max 500 characters)	
Proposed erection of dwelling-house with integrated garage	
Is this a temporary permission? *	☐ Yes ☒ No
If a change of use is to be included in the proposal has it already taken place?  (Answer 'No' if there is no change of use.) *	☐ Yes ☒ No
Has the work already been started and/or completed? *	
No Lyes – Started Lyes - Completed	
Applicant or Agent Details	
Are you an applicant or an agent? * (An agent is an architect, consultant or someone else acting on behalf of the applicant in connection with this application)	☐ Applicant ☒Agent

Agent Details			
Please enter Agent detail	s		
Company/Organisation:	Strathdee Properties Ltd		
Ref. Number:		You must enter a Building Name or Number, or both: *	
First Name: *	Stewart	Building Name:	Viewfield Farm
Last Name: *	Reid	Building Number:	
Telephone Number: *	01340 881784	Address 1 (Street): *	Craigellachie
Extension Number:		Address 2:	
Mobile Number:		Town/City: *	Aberlour
Fax Number:		Country: *	Scotland, UK
		Postcode: *	AB38 9QT
Email Address: *	stewart@strathdeeproperties.com		
Is the applicant an individ	ual or an organisation/corporate entity? * nisation/Corporate entity		
Applicant Det	ails		
Please enter Applicant de	etails		
Title:	Mr	You must enter a Building Name or Number, or both: *	
Other Title:		Building Name:	Viewfield Farm
First Name: *	Gavin	Building Number:	
Last Name: *	Strathdee	Address 1 (Street): *	Craigellachie
Company/Organisation		Address 2:	
Telephone Number: *		Town/City: *	Aberlour
Extension Number:		Country: *	Scotland, UK
Mobile Number:		Postcode: *	AB38 9QT
Fax Number:			
Email Address: *			

Site Address I	Details				
Planning Authority:	Moray Council				
Full postal address of the s	site (including postcode	where available):			
Address 1:					
Address 2:					
Address 3:					
Address 4:					
Address 5:					
Town/City/Settlement:					
Post Code:					
Please identify/describe the	e location of the site or s	sites			
Northing 8	46371		Easting	331209	
Pre-Applicatio  Have you discussed your p				☐ Yes ⊠ No	
Site Area					
Please state the site area:		2919.00			
Please state the measuren	nent type used:	Hectares (ha)	Square Metres (sq.	m)	
Existing Use					
Please describe the curren	t or most recent use: *	(Max 500 characte	rs)		_
Undeveloped land					
Access and Pa	arking				
Are you proposing a new a	show on your drawings	the position of any	existing. Altered or new	Yes No vaccess points, highlighting the change	es
you propose to make. You	should also show existi	ng tootpaths and n	ote if there will be any im	npact on these.	

Are you proposing any change to public paths, public rights of way or affecting any public right of acces	s? * Yes 🗵 No
If Yes please show on your drawings the position of any affected areas highlighting the changes you pro arrangements for continuing or alternative public access.	opose to make, including
How many vehicle parking spaces (garaging and open parking) currently exist on the application Site?	0
How many vehicle parking spaces (garaging and open parking) do you propose on the site (i.e. the Total of existing and any new spaces or a reduced number of spaces)? *	5
Please show on your drawings the position of existing and proposed parking spaces and identify if these types of vehicles (e.g. parking for disabled people, coaches, HGV vehicles, cycles spaces).	e are for the use of particular
Water Supply and Drainage Arrangements	
Will your proposal require new or altered water supply or drainage arrangements? *	Ⅺ Yes ☐ No
Are you proposing to connect to the public drainage network (eg. to an existing sewer)? *	
Yes – connecting to public drainage network	
No – proposing to make private drainage arrangements	
Not Applicable – only arrangements for water supply required	
As you have indicated that you are proposing to make private drainage arrangements, please provide fu	urther details.
What private arrangements are you proposing? *	
New/Altered septic tank.	
Treatment/Additional treatment (relates to package sewage treatment plants, or passive sewage tre	eatment such as a reed bed).
Other private drainage arrangement (such as chemical toilets or composting toilets).	
What private arrangements are you proposing for the New/Altered septic tank? *	
☐ Discharge to land via soakaway.	
□ Discharge to watercourse(s) (including partial soakaway).	
☐ Discharge to coastal waters.	
Please explain your private drainage arrangements briefly here and show more details on your plans ar	nd supporting information: *
Foul water will be taken to a suitable septic tank and then onto an appropriately designed soakaway. to an appropriately designed soakaway.	Surface water will be taken
Do your proposals make provision for sustainable drainage of surface water?? * (e.g. SUDS arrangements) *	⊠ Yes □ No
Note:-	
Please include details of SUDS arrangements on your plans	
Selecting 'No' to the above question means that you could be in breach of Environmental legislation.	

Are you proposing to connect to the public water supply network? *	
X Yes	
No, using a private water supply  No connection required	
If No, using a private water supply, please show on plans the supply and all works needed	to provide it (on or off site).
Assessment of Flood Risk	
Is the site within an area of known risk of flooding? *	☐ Yes ☒ No ☐ Don't Know
If the site is within an area of known risk of flooding you may need to submit a Flood Risk A determined. You may wish to contact your Planning Authority or SEPA for advice on what i	
Do you think your proposal may increase the flood risk elsewhere? *	Yes No Don't Know
Trees	
Are there any trees on or adjacent to the application site? *	X Yes □ No
If Yes, please mark on your drawings any trees, known protected trees and their canopy spany are to be cut back or felled.	pread close to the proposal site and indicate if
Waste Storage and Collection	
Do the plans incorporate areas to store and aid the collection of waste (including recycling)	?* ⊠ Yes □ No
If Yes or No, please provide further details: * (Max 500 characters)	
Recycled material and general refuse will be collected from the track entrance by the local	al authority collection units.
Recycled material and general refuse will be collected from the track entrance by the local Residential Units Including Conversion	al authority collection units.
	al authority collection units.
Residential Units Including Conversion	,
Residential Units Including Conversion  Does your proposal include new or additional houses and/or flats? *	▼ Yes □ No
Residential Units Including Conversion  Does your proposal include new or additional houses and/or flats? *  How many units do you propose in total? *  Please provide full details of the number and types of units on the plans. Additional information in the plans.	
Residential Units Including Conversion  Does your proposal include new or additional houses and/or flats? *  How many units do you propose in total? *  Please provide full details of the number and types of units on the plans. Additional informatistatement.	
Residential Units Including Conversion  Does your proposal include new or additional houses and/or flats? *  How many units do you propose in total? *  Please provide full details of the number and types of units on the plans. Additional information statement.  All Types of Non Housing Development — Proposition of the plans in the plans is a statement of the plans. Additional information of the plans is a statement of	Yes No  ation may be provided in a supporting  sed New Floorspace
Residential Units Including Conversion  Does your proposal include new or additional houses and/or flats? *  How many units do you propose in total? *  Please provide full details of the number and types of units on the plans. Additional informatiatement.  All Types of Non Housing Development — Proposition of the plans of the plans of the plans of the plans. Additional informatiatement.	Yes No  Ation may be provided in a supporting  Sed New Floorspace  Yes No
Residential Units Including Conversion  Does your proposal include new or additional houses and/or flats? *  How many units do you propose in total? *  Please provide full details of the number and types of units on the plans. Additional informa statement.  All Types of Non Housing Development — Proposition Does your proposal alter or create non-residential floorspace? *  Schedule 3 Development  Does the proposal involve a form of development listed in Schedule 3 of the Town and Control of the Town and Co	Yes No  No  Sed New Floorspace  Yes No  One of the development. Your planning

Planning	Service Employee/Elected Member Interest	
	or the applicant's spouse/partner, either a member of staff within the planning service or an of the planning authority? *	☐ Yes ☒ No
Certificat	es and Notices	
	ND NOTICE UNDER REGULATION 15 – TOWN AND COUNTRY PLANNING (DEVELOPME SCOTLAND) REGULATION 2013	ENT MANAGEMENT
	nust be completed and submitted along with the application form. This is most usually Certificate C or Certificate E.	ate A, Form 1,
Are you/the appl	icant the sole owner of ALL the land? *	☐ Yes ☒ No
Is any of the land	part of an agricultural holding? *	☐ Yes ☒ No
Are you able to it	dentify and give appropriate notice to ALL the other owners? *	X Yes ☐ No
	te Required  nd Ownership Certificate is required to complete this section of the proposal:	
Certificate B	and Cwind Ship Certained to Fequined to complete this section of the proposal.	
	nership Certificate	
Certificate and Notice under Regulation 15 of the Town and Country Planning (Development Management Procedure) (Scotland) Regulations 2013		
I hereby certify the	nat	
(1) - No person other than myself/the applicant was an owner [Note 4] of any part of the land to which the application relates at the beginning of the period of 21 days ending with the date of the accompanying application;		
or –		
` '	Applicant has served notice on every person other than myself/the applicant who, at the beging the date of the accompanying application was owner [Note 4] of any part of the land to which	•
Name:	- Strathdee Properties Ltd.	
Address:	Strathdee Properties Ltd. Viewfield Farm, Craigellachie, Aberlour, Scotland, UK, AB38 9QT	
Date of Service of	of Notice: * 22/06/2017	

(2) - None of the land to which the application relates constitutes or forms part of an agricultural holding;
or –
(2) - The land or part of the land to which the application relates constitutes or forms part of an agricultural holding and I have/the applicant has served notice on every person other than myself/himself who, at the beginning of the period of 21 days ending with the date of the accompanying application was an agricultural tenant. These persons are:
Name:
Address:
Date of Service of Notice: *
Signed: Stewart Reid
On behalf of: Mr Gavin Strathdee
Date: 22/06/2017
☑ Please tick here to certify this Certificate. *
Checklist – Application for Planning Permission
Town and Country Planning (Scotland) Act 1997
The Town and Country Planning (Development Management Procedure) (Scotland) Regulations 2013
Please take a few moments to complete the following checklist in order to ensure that you have provided all the necessary information in support of your application. Failure to submit sufficient information with your application may result in your application being deemed invalid. The planning authority will not start processing your application until it is valid.
a) If this is a further application where there is a variation of conditions attached to a previous consent, have you provided a statement to that effect? *  Yes No Not applicable to this application
b) If this is an application for planning permission or planning permission in principal where there is a crown interest in the land, have you provided a statement to that effect? *  Yes No Not applicable to this application
c) If this is an application for planning permission, planning permission in principle or a further application and the application is for development belonging to the categories of national or major development (other than one under Section 42 of the planning Act), have you provided a Pre-Application Consultation Report? *  Yes No Not applicable to this application

Town and Country Planning (Scotland) Act 1997
The Town and Country Planning (Development Management Procedure) (Scotland) Regulations 2013
d) If this is an application for planning permission and the application relates to development belonging to the categories of national or major developments and you do not benefit from exemption under Regulation 13 of The Town and Country Planning (Development Management Procedure) (Scotland) Regulations 2013, have you provided a Design and Access Statement? *  Yes No No not applicable to this application
e) If this is an application for planning permission and relates to development belonging to the category of local developments (subject to regulation 13. (2) and (3) of the Development Management Procedure (Scotland) Regulations 2013) have you provided a Design Statement? *  Yes No X Not applicable to this application
f) If your application relates to installation of an antenna to be employed in an electronic communication network, have you provided an
ICNIRP Declaration? *  Yes No Not applicable to this application
g) If this is an application for planning permission, planning permission in principle, an application for approval of matters specified in conditions or an application for mineral development, have you provided any other plans or drawings as necessary:
<ul> <li>⊠ Site Layout Plan or Block plan.</li> <li>⊠ Elevations.</li> <li>⊠ Floor plans.</li> <li>⊠ Cross sections.</li> <li>⊠ Roof plan.</li> <li>□ Master Plan/Framework Plan.</li> <li>⊠ Landscape plan.</li> <li>⊠ Photographs and/or photomontages.</li> <li>□ Other.</li> </ul>
If Other, please specify: * (Max 500 characters)
Provide copies of the following documents if applicable:
A copy of an Environmental Statement.*  A Design Statement or Design and Access Statement.*  A Flood Risk Assessment.*  A Drainage Impact Assessment (including proposals for Sustainable Drainage Systems).*  Drainage/SUDS layout.*  A Transport Assessment or Travel Plan  Contaminated Land Assessment.*  Habitat Survey.*  A Processing Agreement.*  Other Statements (please specify). (Max 500 characters)

### **Declare – For Application to Planning Authority**

I, the applicant/agent certify that this is an application to the planning authority as described in this form. The accompanying Plans/drawings and additional information are provided as a part of this application.

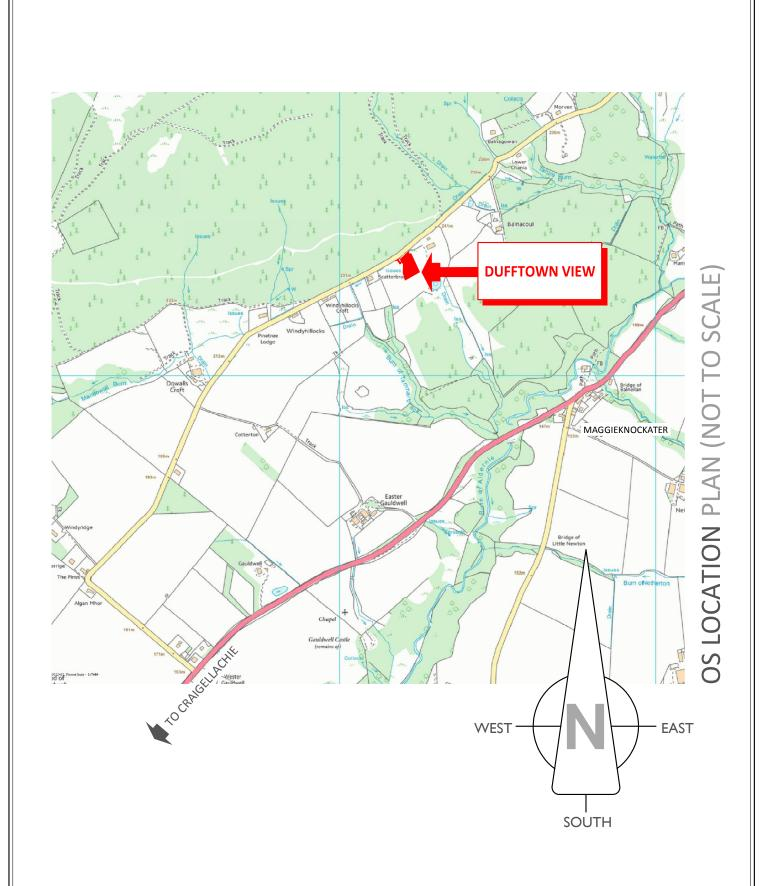
Declaration Name: Mr Stewart Reid

Declaration Date: 22/06/2017

### **Payment Details**

Cheque: STRATHDEE PROPERTIES LTD., 100600

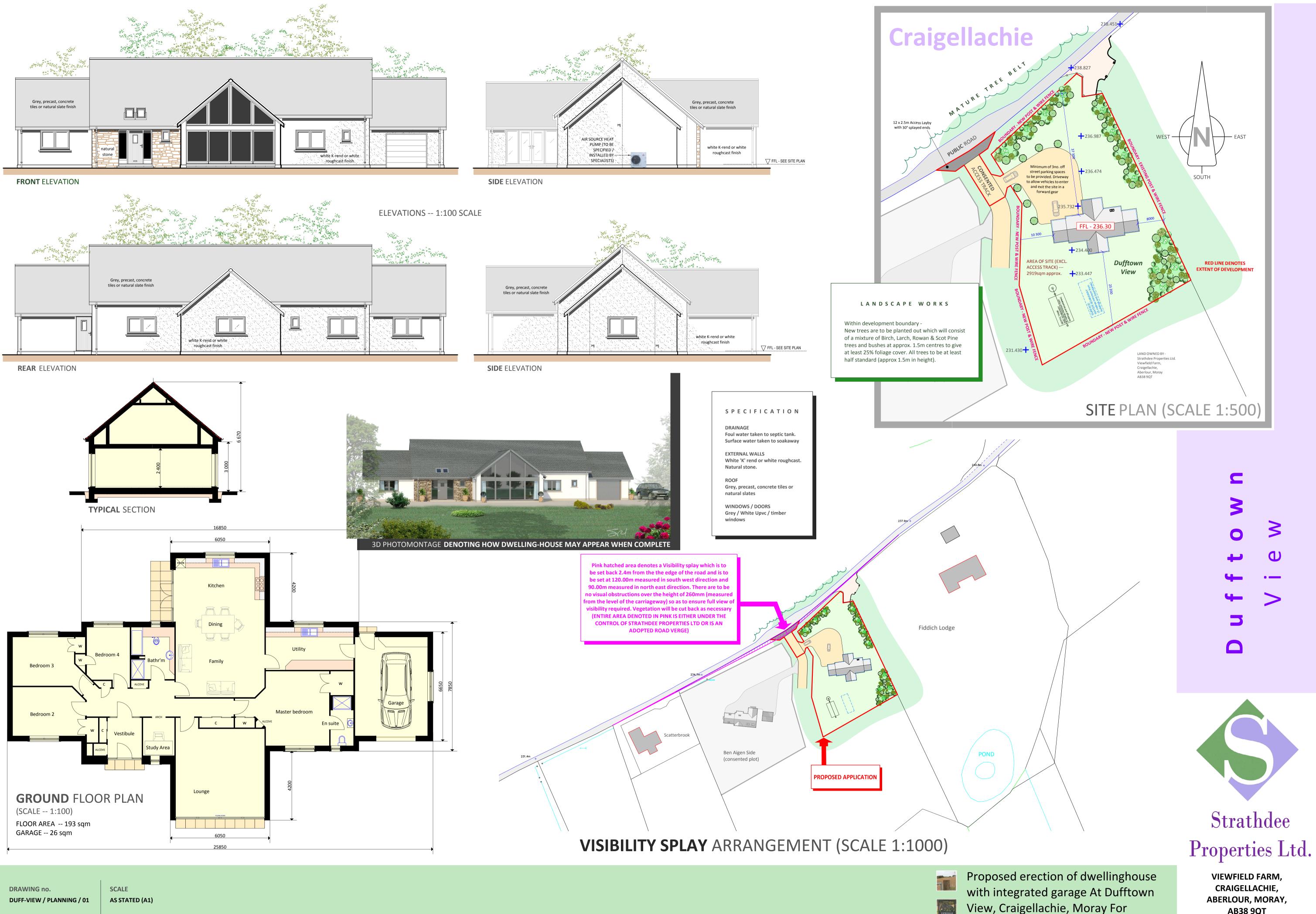
Created: 22/06/2017 15:57



Proposed erection of dwelling-house with integrated garage At Dufftown View, Craigellachie, Moray For Mr Gavin Strathdee

JUNE 2017 S.Reid MCIAT NOT TO SCALE DUFF-VIEW / PLANNING / LP





DATE **DRAWN BY JUNE 2017 S.Reid MCIAT** 

View, Craigellachie, Moray For Mr Gavin Strathdee

planning drawing general arrangement

**AB38 9QT** 

T - (01340) 881784 E - info@strathdeeproperties.com